Vermont Fish and Wildlife Department

Wildlife Management Area Practices Essex District Office

The Vermont Fish & Wildlife Department

The mission of the Vermont Fish & Wildlife Department is the conservation of our fish, wildlife, plants and their habitats for the people of Vermont



What we conserve



Natural communities



Fish



Habitat



Invertebrates



Wildlife



Plants

Who we serve



Wildlife watchers



Future generations



Anglers



Hunters and trappers



Communities



Landowners

Funding

> Pittman Roberts
> License Fees
> Vermont Duck Stamp
> Capital Projects
> NGO Matching Funds
> Various Grants



- > Aerial Survey
 - Midwinter Survey
 - Preseason Survey
- > Breeding Waterfowl Plot Survey
- > Nest Box Survey
- Goose Nesting Survey
- > Woodcock Singing Ground Survey
- Marsh Bird Survey
- > Dove Survey




SNOW GEESE

Mar Land



VFWD Nest Box Program

- Maintained in Winter
- Protected with Predator Guards
- Checked for Utilization









Wood Duck



Hooded Merganser



Goldeneye

Nest Box Program 2019

489 Nest Boxes

81% Used by Waterfowl Wood Duck (60%) Hooded Merganser (9.4%) Common Goldeneye (0.2%) Common Merganser (11.4%)

Waterfowl Banding

Cannon Net

Vermont Waterfowl Banding 2019

| Mallard | 213 |
|------------------|-----|
| Wood Duck | 866 |
| Canada Goose | 555 |
| Hooded Merganser | 6 |
| Black Duck | 9 |

Total

1,649



Bait Trap



Cannon Net



Banded Black Duck



Applying Band



Goose Drive





Outreach and Education









Waterfowl Hunting









45 Species of Ducks, Geese and Swans in North America

30+ Species Observed in Vermont

Vermont Top Harvest Species (collectively make up ~ 90% of Vermont harvest) Mallard Wood Duck Black Duck Green-winged Teal Common Goldeneye Ring-necked Duck

Other Species Commonly Seen Blue-winged Teal Pintail Gadwall Wigeon Scaup (Lesser and Greater) Bufflehead Hooded Merganser Common Merganser Gadwall

Controlled Hunting Areas



Dead Creek WMA



Mud Creek WMA



Dead Creek WMA



Mud Creek WMA

Water Level Management



Mud Creek WMA

9 WMAs with Waterfowl Impoundments

25 Dikes



Water Level Management Dead Creek WMA





Smartweed

Waterfowl Feeding In Moist Soil Unit

Grassland Management



Nesting Mallard









Forest Management















Research










Wetland Restoration









Dead Creek WMA











Wetland Conservation

國的思想的發展

小动物

The second second

Vermont Duck Stamp Fund

Established by Legislature in 1985

First Duck Stamp in 1986

Raised \$4.7 million

Spent \$2.2 million on Projects

Current Balance of \$ 2.4 million

Interest Balance of \$301,600

Completed 96 Projects involving 12,199 acres



Long-tailed Duck 2001 VT Stamp Image



Examples of Wetland Projects



Pomainville WMA Pittsford



Lower Otter Creek WMA Ferrisburg



Halfmoon Cove WMA Colchester



Clyde River Access Area Brighton



Johns River Derby



Rock River WMA Highgate



VFWD EPA-Funded Wetland Acquisition and Restoration Grant



Summary

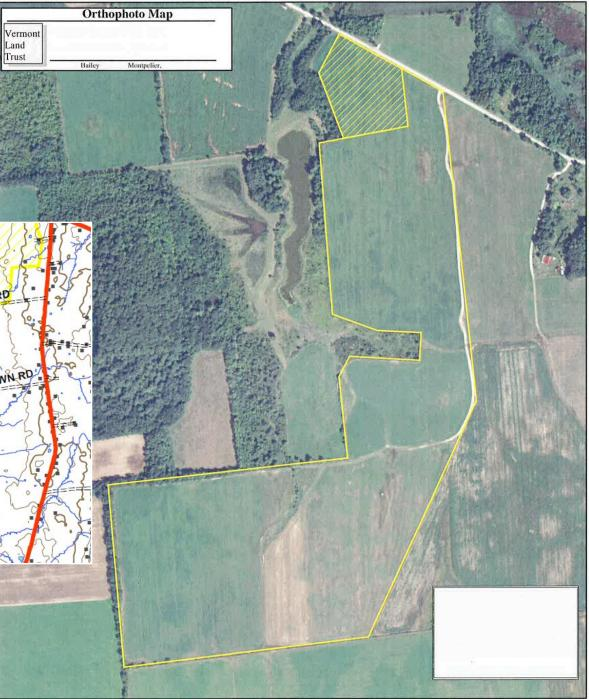
- Overview How did this come to be?
- FY20 and FY21 Funds total \$4.35 million
- Future Opportunities
- Minimum Requirements
- Steering Committee: Representation from DEC, Fisheries and Wildlife.

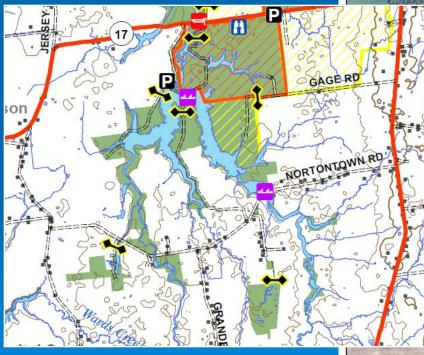


Current Project Analysis

| Project | Town | Restorable acres | Total acres | % restored | How initiated | Status |
|----------------|------------|---------------------|-------------|------------|---------------------|-----------------|
| Rock River | Highgate | 21 | 124 | 17% | Real estate listing | Closing date |
| Dead Creek | | 88 | 93 | 95% | Real estate listing | Signed P&S |
| Malletts Creek | Colchester | 20 | 80 | 25% | Partner contact | P&S |
| East Creek | | 10 | 38 | 26% | Cold call letter | Appraisal |
| Intervale | Colchester | 104 | 142 | 73% | Cold call letter | Appraisal |
| Dead Creek | | 194 | 214 | 91% | Cold call letter | Early |
| Dead Creek | | 119 | 124 | 96% | Cold call letter | Appraisal |
| Intervale | | 100 | 124 | 81% | Farm retirement | Signed P&S |
| Lemon Fair | Bridport | TBD | | | Long-time lessee | Early |
| Grand Total | | 656 | 939 | 70% | | |

Dead Creek WMA 98 acres





Rock River WMA – 124 acres





Intervale WMA 124 acres



1 inch = 500 feet

and a series



1 inch = 3,333 feet



Goal: 4-5 closings in 1 year

Currently have 3 signed P&S and working on 6 more Wetland

æ

Restoration

Team

5



adline



Partners in Wetland Conservation







ANRCS Natural Resources Conservation Service



SAVING THE LAST GREAT PLACES ON EARTH

Questions?

